

1 in = 2,400 ft

This map was compiled for tax administration purposes only. It does not represent a legal property survey.

Tax Year:
2019

Map Printed:
6/5/2019

**Dorr Twp
T4N R12W**

- Gaps
- Overlaps
- Waterbody

Parcel Prefix:
03-05-0-



INDEX



1 in = 400 ft

This map was compiled for tax administration purposes only. It does not represent a legal property survey.

Tax Year: 2019

Map Printed: 6/5/2019

**Dorr Twp
T4N R12W**

	Gaps
	Overlaps
	Waterbody

Parcel Prefix: 03-05-002-

06	05	04	03	02	01
07	08	09	10	11	12
18	17	16	15	14	13
19	20	21	22	23	24
30	29	28	27	26	25
31	32	33	34	35	36

SECTION 2



1 in = 400 ft

This map was compiled for tax administration purposes only. It does not represent a legal property survey.

Tax Year: 2019

Map Printed: 6/5/2019

**Dorr Twp
T4N R12W**

- Gaps
- Overlaps
- Waterbody

Parcel Prefix: 03-05-004-

06	05	04	03	02	01
07	08	09	10	11	12
18	17	16	15	14	13
19	20	21	22	23	24
30	29	28	27	26	25
31	32	33	34	35	36

SECTION 4



1 in = 400 ft

This map was compiled for tax administration purposes only. It does not represent a legal property survey.

Tax Year: 2019

Map Printed: 6/5/2019

**Dorr Twp
T4N R12W**

- Gaps
- Overlaps
- Waterbody

Parcel Prefix: 03-05-005-

06	05	04	03	02	01
07	08	09	10	11	12
18	17	16	15	14	13
19	20	21	22	23	24
30	29	28	27	26	25
31	32	33	34	35	36

SECTION 5



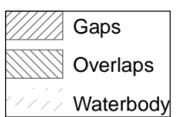
1 in = 400 ft

This map was compiled for tax administration purposes only. It does not represent a legal property survey.

Tax Year: 2019

Map Printed: 6/5/2019

Dorr Twp T4N R12W



Parcel Prefix: 03-05-006-

06	05	04	03	02	01
07	08	09	10	11	12
18	17	16	15	14	13
19	20	21	22	23	24
30	29	28	27	26	25
31	32	33	34	35	36

SECTION 6





1 in = 400 ft

This map was compiled for tax administration purposes only. It does not represent a legal property survey.

Tax Year: 2019

Map Printed: 6/5/2019

**Dorr Twp
T4N R12W**

- Gaps
- Overlaps
- Waterbody

Parcel Prefix: 03-05-007-

06	05	04	03	02	01
07	08	09	10	11	12
18	17	16	15	14	13
19	20	21	22	23	24
30	29	28	27	26	25
31	32	33	34	35	36

SECTION 7



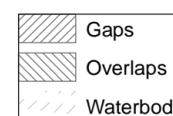
1 in = 400 ft

This map was compiled for tax administration purposes only. It does not represent a legal property survey.

Tax Year: 2019

Map Printed: 6/5/2019

**Dorr Twp
T4N R12W**



Parcel Prefix: 03-05-008-

06	05	04	03	02	01
07	08	09	10	11	12
18	17	16	15	14	13
19	20	21	22	23	24
30	29	28	27	26	25
31	32	33	34	35	36

SECTION 8



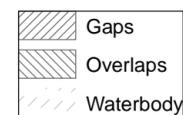
1 in = 200 ft

This map was compiled for tax administration purposes only. It does not represent a legal property survey.

Tax Year: 2019

Map Printed: 6/5/2019

**Dorr Twp
T4N R12W**



Parcel Prefix: 03-05-009-

06	05	04	03	02	01
07	08	09	10	11	12
18	17	16	15	14	13
19	20	21	22	23	24
30	29	28	27	26	25
31	32	33	34	35	36

SECTION 9SE





1 in = 400 ft

This map was compiled for tax administration purposes only. It does not represent a legal property survey.

Tax Year: 2019

Map Printed: 6/5/2019

**Dorr Twp
T4N R12W**

See SECTION 9SE

	Gaps
	Overlaps
	Waterbody

Parcel Prefix: 03-05-010-

06	05	04	03	02	01
07	08	09	10	11	12
18	17	16	15	14	13
19	20	21	22	23	24
30	29	28	27	26	25
31	32	33	34	35	36

SECTION 10



1 in = 400 ft

This map was compiled for tax administration purposes only. It does not represent a legal property survey.

Tax Year: 2019

Map Printed: 6/5/2019

**Dorr Twp
T4N R12W**

- Gaps
- Overlaps
- Waterbody

Parcel Prefix: 03-05-011-

06	05	04	03	02	01
07	08	09	10	11	12
18	17	16	15	14	13
19	20	21	22	23	24
30	29	28	27	26	25
31	32	33	34	35	36

SECTION 11



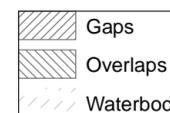
1 in = 400 ft

This map was compiled for tax administration purposes only. It does not represent a legal property survey.

Tax Year: 2019

Map Printed: 6/5/2019

Dorr Twp
T4N R12W



Parcel Prefix: 03-05-012-

06	05	04	03	02	01
07	08	09	10	11	12
18	17	16	15	14	13
19	20	21	22	23	24
30	29	28	27	26	25
31	32	33	34	35	36

SECTION 12



See
SECTION
12SE



See
**SECTION
12SE**

See
**SECTION
13NE**

See
**SECTION
13SW**



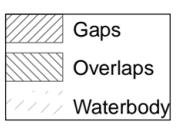
1 in = 400 ft

This map was compiled for tax administration purposes only. It does not represent a legal property survey.

Tax Year: 2019

Map Printed: 6/5/2019

**Dorr Twp
T4N R12W**



Parcel Prefix: 03-05-013-

06	05	04	03	02	01
07	08	09	10	11	12
18	17	16	15	14	13
19	20	21	22	23	24
30	29	28	27	26	25
31	32	33	34	35	36

SECTION 13



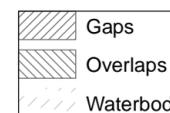
1 in = 200 ft

This map was compiled for tax administration purposes only. It does not represent a legal property survey.

Tax Year: 2019

Map Printed: 6/5/2019

Dorr Twp T4N R12W



Parcel Prefix: 03-05-013-

06	05	04	03	02	01
07	08	09	10	11	12
18	17	16	15	14	13
19	20	21	22	23	24
30	29	28	27	26	25
31	32	33	34	35	36

SECTION 13NE





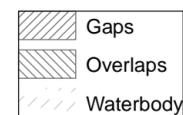
1 in = 200 ft

This map was compiled for tax administration purposes only. It does not represent a legal property survey.

Tax Year: 2019

Map Printed: 6/5/2019

**Dorr Twp
T4N R12W**



Parcel Prefix: 03-05-013-

06	05	04	03	02	01
07	08	09	10	11	12
18	17	16	15	14	13
19	20	21	22	23	24
30	29	28	27	26	25
31	32	33	34	35	36

SECTION 13SW





See
**SECTION
14NW**

See
**SECTION
15SE**



1 in = 400 ft

This map was compiled for tax administration purposes only. It does not represent a legal property survey.

Tax Year: 2019

Map Printed: 6/5/2019

**Dorr Twp
T4N R12W**

	Gaps
	Overlaps
	Waterbody

Parcel Prefix: 03-05-014-

06	05	04	03	02	01
07	08	09	10	11	12
18	17	16	15	14	13
19	20	21	22	23	24
30	29	28	27	26	25
31	32	33	34	35	36

SECTION 14



1 in = 200 ft

This map was compiled for tax administration purposes only. It does not represent a legal property survey.

**Tax Year:
2019**

**Map Printed:
6/5/2019**

**Dorr Twp
T4N R12W**

	Gaps
	Overlaps
	Waterbody

**Parcel Prefix:
03-05-014-**

06	05	04	03	02	01
07	08	09	10	11	12
18	17	16	15	14	13
19	20	21	22	23	24
30	29	28	27	26	25
31	32	33	34	35	36

SECTION 14NW



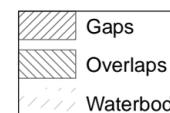
1 in = 400 ft

This map was compiled for tax administration purposes only. It does not represent a legal property survey.

Tax Year: 2019

Map Printed: 6/5/2019

Dorr Twp
T4N R12W



Parcel Prefix: 03-05-015-

06	05	04	03	02	01
07	08	09	10	11	12
18	17	16	15	14	13
19	20	21	22	23	24
30	29	28	27	26	25
31	32	33	34	35	36

SECTION 15



See SECTION 16NE

See SECTION 15NW

See SECTION 15NE

See SECTION 16SE

See SECTION 15SW

See SECTION 15SE



1 in = 200 ft

This map was compiled for tax administration purposes only. It does not represent a legal property survey.

Tax Year: 2019

Map Printed: 6/5/2019

**Dorr Twp
T4N R12W**

- Gaps
- Overlaps
- Waterbody

Parcel Prefix: 03-05-015-

06	05	04	03	02	01
07	08	09	10	11	12
18	17	16	15	14	13
19	20	21	22	23	24
30	29	28	27	26	25
31	32	33	34	35	36

SECTION 15NE



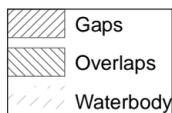
1 in = 200 ft

This map was compiled for tax administration purposes only. It does not represent a legal property survey.

Tax Year: 2019

Map Printed: 6/5/2019

Dorr Twp T4N R12W



Parcel Prefix: 03-05-015-

06	05	04	03	02	01
07	08	09	10	11	12
18	17	16	15	14	13
19	20	21	22	23	24
30	29	28	27	26	25
31	32	33	34	35	36

SECTION 15NW





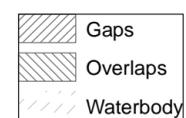
1 in = 200 ft

This map was compiled for tax administration purposes only. It does not represent a legal property survey.

**Tax Year:
2019**

**Map Printed:
6/5/2019**

**Dorr Twp
T4N R12W**



**Parcel Prefix:
03-05-015-**

06	05	04	03	02	01
07	08	09	10	11	12
18	17	16	15	14	13
19	20	21	22	23	24
30	29	28	27	26	25
31	32	33	34	35	36

SECTION 15SE



1 in = 200 ft

This map was compiled for tax administration purposes only. It does not represent a legal property survey.

Tax Year: 2019

Map Printed: 6/5/2019

**Dorr Twp
T4N R12W**

- Gaps
- Overlaps
- Waterbody

Parcel Prefix: 03-05-015-

06	05	04	03	02	01
07	08	09	10	11	12
18	17	16	15	14	13
19	20	21	22	23	24
30	29	28	27	26	25
31	32	33	34	35	36

SECTION 15SW



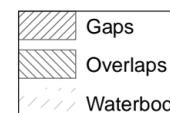
1 in = 200 ft

This map was compiled for tax administration purposes only. It does not represent a legal property survey.

Tax Year: 2019

Map Printed: 6/5/2019

Dorr Twp
T4N R12W

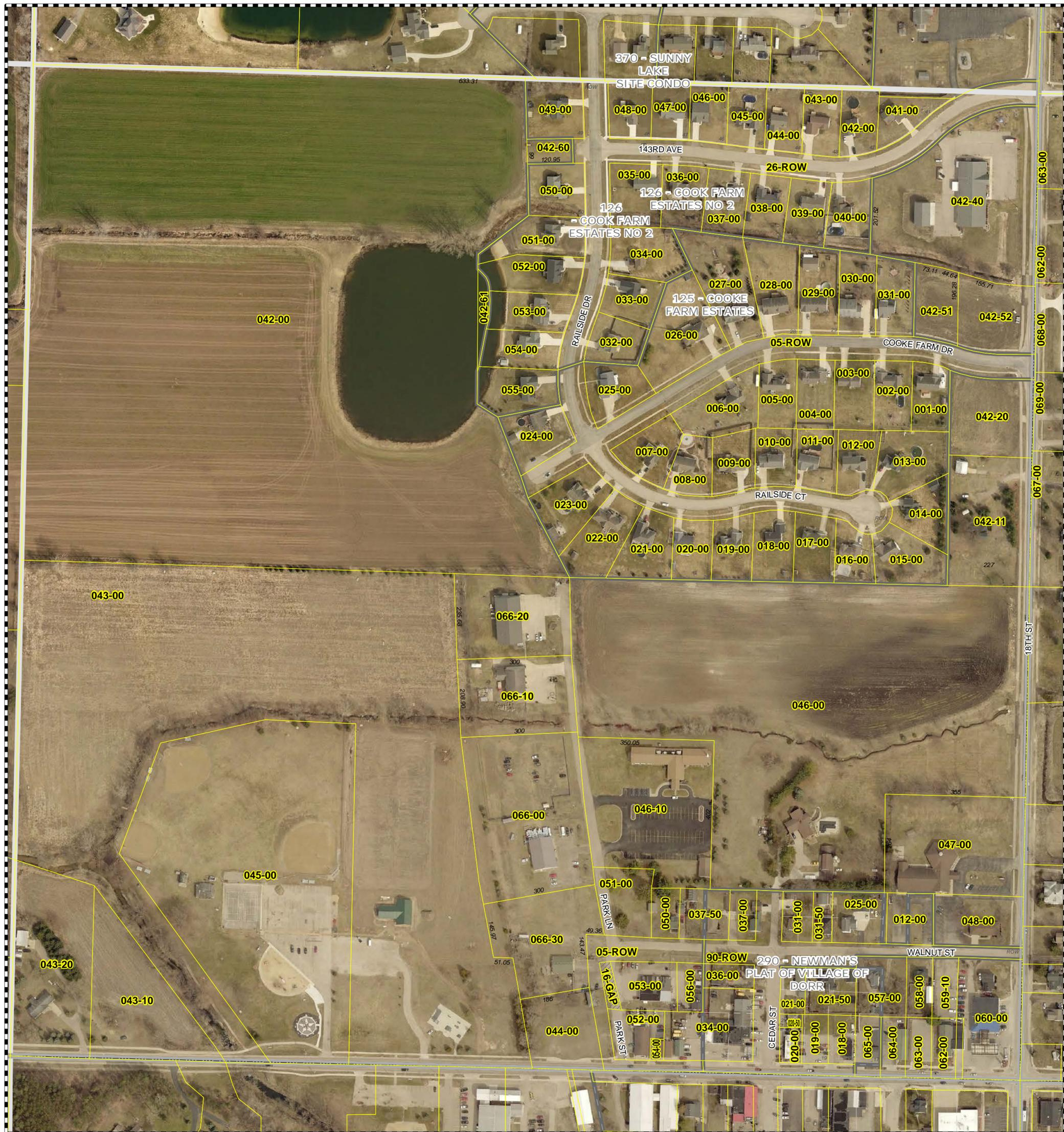


Parcel Prefix: 03-05-016-

06	05	04	03	02	01
07	08	09	10	11	12
18	17	16	15	14	13
19	20	21	22	23	24
30	29	28	27	26	25
31	32	33	34	35	36

SECTION 16NE





1 in = 200 ft

This map was compiled for tax administration purposes only. It does not represent a legal property survey.

Tax Year: 2019

Map Printed: 6/5/2019

**Dorr Twp
T4N R12W**

- Gaps
- Overlaps
- Waterbody

Parcel Prefix: 03-05-016-

06	05	04	03	02	01
07	08	09	10	11	12
18	17	16	15	14	13
19	20	21	22	23	24
30	29	28	27	26	25
31	32	33	34	35	36

SECTION 16SE




1 in = 200 ft

This map was compiled for tax administration purposes only. It does not represent a legal property survey.

**Tax Year:
2019**

**Map Printed:
6/5/2019**

**Dorr Twp
T4N R12W**



**Parcel Prefix:
03-05-016-**

06	05	04	03	02	01
07	08	09	10	11	12
18	17	16	15	14	13
19	20	21	22	23	24
30	29	28	27	26	25
31	32	33	34	35	36

SECTION 16SW





1 in = 400 ft

This map was compiled for tax administration purposes only. It does not represent a legal property survey.

Tax Year: 2019

Map Printed: 6/5/2019

**Dorr Twp
T4N R12W**

- Gaps
- Overlaps
- Waterbody

Parcel Prefix: 03-05-017-

06	05	04	03	02	01
07	08	09	10	11	12
18	17	16	15	14	13
19	20	21	22	23	24
30	29	28	27	26	25
31	32	33	34	35	36

SECTION 17



1 in = 200 ft

This map was compiled for tax administration purposes only. It does not represent a legal property survey.

Tax Year: 2019

Map Printed: 6/5/2019

**Dorr Twp
T4N R12W**

- Gaps
- Overlaps
- Waterbody

Parcel Prefix: 03-05-019-

06	05	04	03	02	01
07	08	09	10	11	12
18	17	16	15	14	13
19	20	21	22	23	24
30	29	28	27	26	25
31	32	33	34	35	36

SECTION 19SE



1 in = 400 ft

This map was compiled for tax administration purposes only. It does not represent a legal property survey.

Tax Year: 2019

Map Printed: 6/5/2019

**Dorr Twp
T4N R12W**

	Gaps
	Overlaps
	Waterbody

Parcel Prefix: 03-05-020-

06	05	04	03	02	01
07	08	09	10	11	12
18	17	16	15	14	13
19	20	21	22	23	24
30	29	28	27	26	25
31	32	33	34	35	36

SECTION 20



See
**SECTION
16SW**

See
**SECTION
16SE**

See
**SECTION
21NW**

See
**SECTION
21NE**

See
**SECTION
21SW**



1 in = 400 ft

This map was compiled for tax administration purposes only. It does not represent a legal property survey.

**Tax Year:
2019**

**Map Printed:
6/5/2019**

**Dorr Twp
T4N R12W**

- Gaps
- Overlaps
- Waterbody

**Parcel Prefix:
03-05-021-**

06	05	04	03	02	01
07	08	09	10	11	12
18	17	16	15	14	13
19	20	21	22	23	24
30	29	28	27	26	25
31	32	33	34	35	36

SECTION 21



1 in = 200 ft

This map was compiled for tax administration purposes only. It does not represent a legal property survey.

Tax Year: 2019

Map Printed: 6/5/2019

**Dorr Twp
T4N R12W**

- Gaps
- Overlaps
- Waterbody

Parcel Prefix: 03-05-021-

06	05	04	03	02	01
07	08	09	10	11	12
18	17	16	15	14	13
19	20	21	22	23	24
30	29	28	27	26	25
31	32	33	34	35	36

SECTION 21NE



1 in = 200 ft

This map was compiled for tax administration purposes only. It does not represent a legal property survey.

Tax Year: 2019

Map Printed: 6/5/2019

**Dorr Twp
T4N R12W**

- Gaps
- Overlaps
- Waterbody

Parcel Prefix: 03-05-021-

06	05	04	03	02	01
07	08	09	10	11	12
18	17	16	15	14	13
19	20	21	22	23	24
30	29	28	27	26	25
31	32	33	34	35	36

SECTION 21NW



1 in = 400 ft

This map was compiled for tax administration purposes only. It does not represent a legal property survey.

Tax Year: 2019

Map Printed: 6/5/2019

**Dorr Twp
T4N R12W**

	Gaps
	Overlaps
	Waterbody

Parcel Prefix: 03-05-022-

06	05	04	03	02	01
07	08	09	10	11	12
18	17	16	15	14	13
19	20	21	22	23	24
30	29	28	27	26	25
31	32	33	34	35	36

SECTION 22



1 in = 200 ft

This map was compiled for tax administration purposes only. It does not represent a legal property survey.

Tax Year: 2019

Map Printed: 6/5/2019

**Dorr Twp
T4N R12W**

	Gaps
	Overlaps
	Waterbody

Parcel Prefix: 03-05-022-

06	05	04	03	02	01
07	08	09	10	11	12
18	17	16	15	14	13
19	20	21	22	23	24
30	29	28	27	26	25
31	32	33	34	35	36

SECTION 22SE



050 - ARNDT
PLAT

330 - RANCHERO
ESTATES
NO 3

340 - RANCHERO
ESTATES NO 4

350 - RANCHERO
ESTATES NO 5



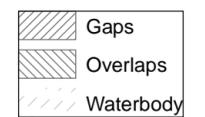
1 in = 200 ft

*This map was compiled
for tax administration
purposes only.
It does not represent a
legal property survey.*

**Tax Year:
2019**

**Map Printed:
6/5/2019**

**Dorr Twp
T4N R12W**



**Parcel Prefix:
03-05-022-**

06	05	04	03	02	01
07	08	09	10	11	12
18	17	16	15	14	13
19	20	21	22	23	24
30	29	28	27	26	25
31	32	33	34	35	36

SECTION 22SW



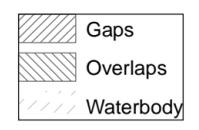
1 in = 400 ft

This map was compiled for tax administration purposes only. It does not represent a legal property survey.

Tax Year: 2019

Map Printed: 6/5/2019

**Dorr Twp
T4N R12W**



Parcel Prefix: 03-05-023-

06	05	04	03	02	01
07	08	09	10	11	12
18	17	16	15	14	13
19	20	21	22	23	24
30	29	28	27	26	25
31	32	33	34	35	36

SECTION 23



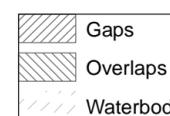
1 in = 200 ft

This map was compiled for tax administration purposes only. It does not represent a legal property survey.

Tax Year: 2019

Map Printed: 6/5/2019

**Dorr Twp
T4N R12W**



Parcel Prefix: 03-05-023-

06	05	04	03	02	01
07	08	09	10	11	12
18	17	16	15	14	13
19	20	21	22	23	24
30	29	28	27	26	25
31	32	33	34	35	36

SECTION 23NW



1 in = 400 ft

This map was compiled for tax administration purposes only. It does not represent a legal property survey.

Tax Year:
2019

Map Printed:
6/5/2019

Dorr Twp
T4N R12W

- Gaps
- Overlaps
- Waterbody

Parcel Prefix:
03-05-024-

06	05	04	03	02	01
07	08	09	10	11	12
18	17	16	15	14	13
19	20	21	22	23	24
30	29	28	27	26	25
31	32	33	34	35	36

SECTION 24



1 in = 400 ft

This map was compiled for tax administration purposes only. It does not represent a legal property survey.

Tax Year: 2019

Map Printed: 6/5/2019

**Dorr Twp
T4N R12W**

- Gaps
- Overlaps
- Waterbody

Parcel Prefix: 03-05-025-

06	05	04	03	02	01
07	08	09	10	11	12
18	17	16	15	14	13
19	20	21	22	23	24
30	29	28	27	26	25
31	32	33	34	35	36

SECTION 25



1 in = 400 ft

This map was compiled for tax administration purposes only. It does not represent a legal property survey.

Tax Year: 2019

Map Printed: 6/5/2019

**Dorr Twp
T4N R12W**

- Gaps
- Overlaps
- Waterbody

Parcel Prefix: 03-05-026-

06	05	04	03	02	01
07	08	09	10	11	12
18	17	16	15	14	13
19	20	21	22	23	24
30	29	28	27	26	25
31	32	33	34	35	36

SECTION 26

See
**SECTION
22SW**

See
**SECTION
22SE**



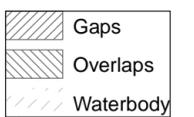
1 in = 400 ft

This map was compiled for tax administration purposes only. It does not represent a legal property survey.

**Tax Year:
2019**

**Map Printed:
6/5/2019**

**Dorr Twp
T4N R12W**



**Parcel Prefix:
03-05-027-**

06	05	04	03	02	01
07	08	09	10	11	12
18	17	16	15	14	13
19	20	21	22	23	24
30	29	28	27	26	25
31	32	33	34	35	36

SECTION 27



See
SECTION
21SW

SANDY 385 -
DY SUB



1 in = 400 ft

This map was compiled for tax administration purposes only. It does not represent a legal property survey.

Tax Year: 2019

Map Printed: 6/5/2019

**Dorr Twp
T4N R12W**

- Gaps
- Overlaps
- Waterbody

Parcel Prefix: 03-05-028-

06	05	04	03	02	01
07	08	09	10	11	12
18	17	16	15	14	13
19	20	21	22	23	24
30	29	28	27	26	25
31	32	33	34	35	36

SECTION 28



See
**SECTION
20SW**

See
**SECTION
29NW**



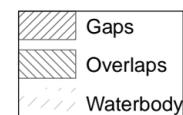
1 in = 400 ft

*This map was compiled
for tax administration
purposes only.
It does not represent a
legal property survey.*

**Tax Year:
2019**

**Map Printed:
6/5/2019**

**Dorr Twp
T4N R12W**



**Parcel Prefix:
03-05-029-**

06	05	04	03	02	01
07	08	09	10	11	12
18	17	16	15	14	13
19	20	21	22	23	24
30	29	28	27	26	25
31	32	33	34	35	36

SECTION 29

380 - SANDY RIDGE



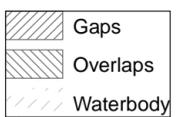
1 in = 200 ft

This map was compiled for tax administration purposes only. It does not represent a legal property survey.

Tax Year: 2019

Map Printed: 6/5/2019

Dorr Twp
T4N R12W



Parcel Prefix: 03-05-029-

06	05	04	03	02	01
07	08	09	10	11	12
18	17	16	15	14	13
19	20	21	22	23	24
30	29	28	27	26	25
31	32	33	34	35	36

SECTION 29NW



See SECTION 19SE



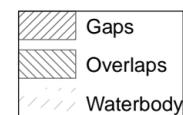
1 in = 400 ft

This map was compiled for tax administration purposes only. It does not represent a legal property survey.

Tax Year: 2019

Map Printed: 6/5/2019


**Dorr Twp
T4N R12W**

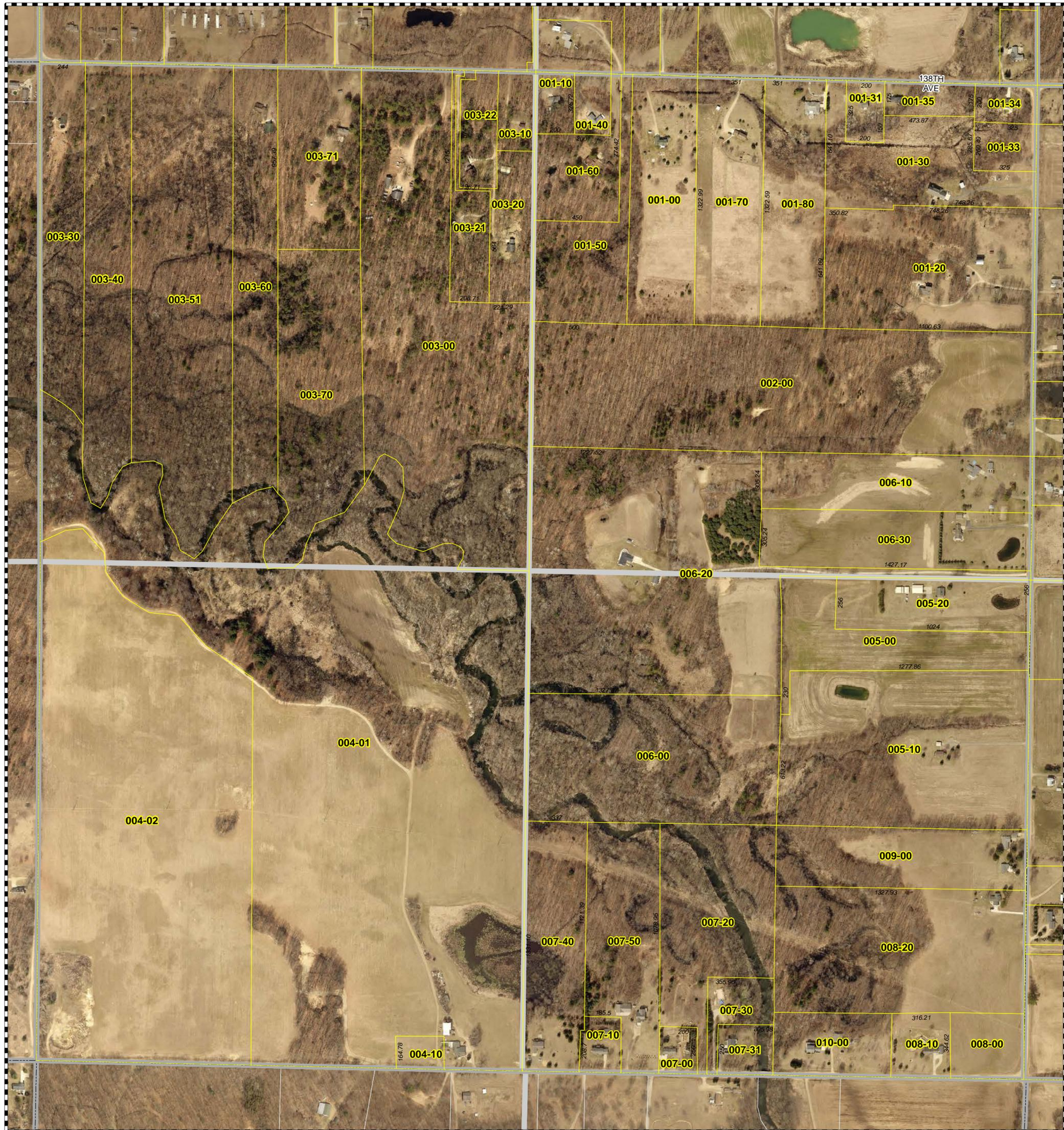


Parcel Prefix: 03-05-030-

06	05	04	03	02	01
07	08	09	10	11	12
18	17	16	15	14	13
19	20	21	22	23	24
30	29	28	27	26	25
31	32	33	34	35	36

SECTION 30





1 in = 400 ft

This map was compiled for tax administration purposes only. It does not represent a legal property survey.

Tax Year: 2019

Map Printed: 6/5/2019

**Dorr Twp
T4N R12W**

- Gaps
- Overlaps
- Waterbody

Parcel Prefix: 03-05-031-

06	05	04	03	02	01
07	08	09	10	11	12
18	17	16	15	14	13
19	20	21	22	23	24
30	29	28	27	26	25
31	32	33	34	35	36

SECTION 31



1 in = 400 ft

This map was compiled for tax administration purposes only. It does not represent a legal property survey.

Tax Year: 2019

Map Printed: 6/5/2019

**Dorr Twp
T4N R12W**

- Gaps
- Overlaps
- Waterbody

Parcel Prefix: 03-05-032-

06	05	04	03	02	01
07	08	09	10	11	12
18	17	16	15	14	13
19	20	21	22	23	24
30	29	28	27	26	25
31	32	33	34	35	36

SECTION 32



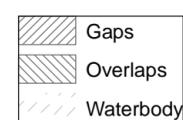
1 in = 400 ft

This map was compiled for tax administration purposes only. It does not represent a legal property survey.

**Tax Year:
2019**

**Map Printed:
6/5/2019**

**Dorr Twp
T4N R12W**



**Parcel Prefix:
03-05-034-**

06	05	04	03	02	01
07	08	09	10	11	12
18	17	16	15	14	13
19	20	21	22	23	24
30	29	28	27	26	25
31	32	33	34	35	36

SECTION 34



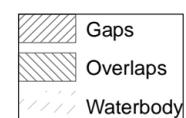
1 in = 400 ft

This map was compiled for tax administration purposes only. It does not represent a legal property survey.

**Tax Year:
2019**

**Map Printed:
6/5/2019**

**Dorr Twp
T4N R12W**



**Parcel Prefix:
03-05-035-**

06	05	04	03	02	01
07	08	09	10	11	12
18	17	16	15	14	13
19	20	21	22	23	24
30	29	28	27	26	25
31	32	33	34	35	36

SECTION 35



1 in = 400 ft

This map was compiled for tax administration purposes only. It does not represent a legal property survey.

Tax Year: 2019

Map Printed: 6/5/2019

**Dorr Twp
T4N R12W**

	Gaps
	Overlaps
	Waterbody

Parcel Prefix: 03-05-036-

06	05	04	03	02	01
07	08	09	10	11	12
18	17	16	15	14	13
19	20	21	22	23	24
30	29	28	27	26	25
31	32	33	34	35	36

SECTION 36



1 in = 200 ft

This map was compiled for tax administration purposes only. It does not represent a legal property survey.

Tax Year: 2019

Map Printed: 6/5/2019

**Dorr Twp
T4N R12W**

- Gaps
- Overlaps
- Waterbody

Parcel Prefix: 03-05-036-

06	05	04	03	02	01
07	08	09	10	11	12
18	17	16	15	14	13
19	20	21	22	23	24
30	29	28	27	26	25
31	32	33	34	35	36

SECTION 36NE